



Northholm Transport Guide

Challenging minds. Creating futures.

Contents

Welcome to Northholm Grammar	1
Kellyville	2
The Ponds	4
Hybrid Route - North Kellyville area and Glenorie	6
The Gables, Pitt Town and Cattai	8
Pennant Hills	10
West Pennant Hills and Beecroft	12
Castle Hill	14
Calston	16
Kenthurst, Glenhaven and Dural	18
Maralyla, Maroota, Canoelands and Glenorie	20
Berowra and Hornsby	22
Box Hill	24





their development.

The idyllic campus, nestled in natural

bushland, is a hidden gem in Arcadia.

Closely connected to the Hills and

Hornsby Districts of northern Sydney,

Northholm Grammar delivers a

at larger independent schools,

cared for and cared about.

distinctive education that offers a

level of care, beyond that available

where each child is known, respected,

Christopher BradburyPrincipal

The following pages contain the

bus services available to students

commuting to and from Northholm.

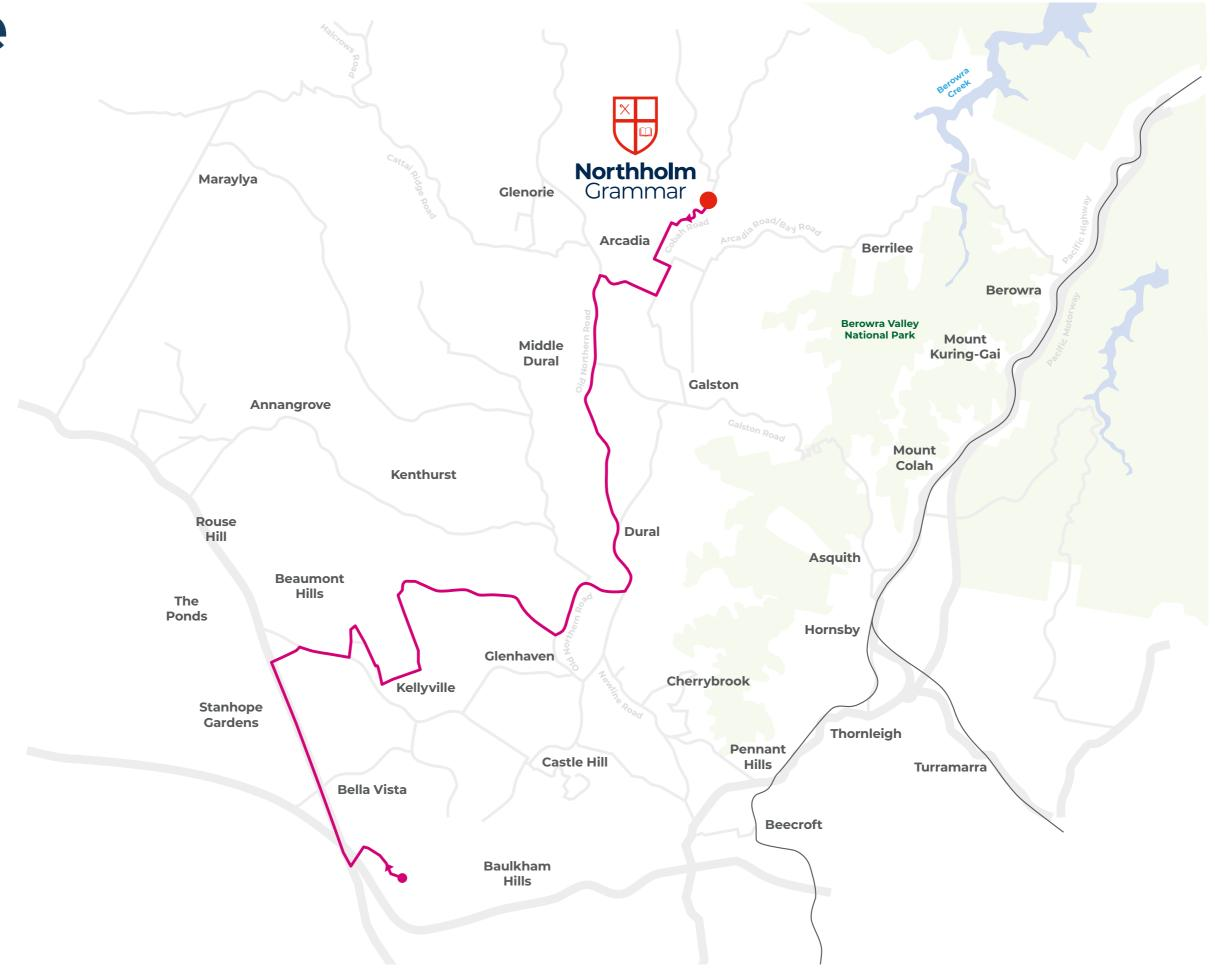
Kellyville

Morning Inbound

Seven Hills Rd opposite Hilda Rd Seven Hills Rd before Solar Ave 7.02am Bella Vista Metro Mawson Ave after Florey St 7.10am Balmoral T-Way northbound 7.12am Samantha Riley Dr after Macquarie Ave 7.16am Windsor Rd after Samantha Riley Dr 7.18am Acres Rd after Diana Ave Greenwood Rd after Womboyne Ave 7.24am Wrights Rd before Jonquil Pde 7.29am Green Rd after Wrights Rd 7.32am Green Rd at Ted Pike Reserve Then express to Northholm Grammar School Arrive Northholm Grammar School

Afternoon bound

Departs Northholm Grammar School 3.00pm Green Rd at Ted Pike Reserve 3.35pm Wrights Rd after Green Rd 3.38pm Wrights Rd after St Pauls Ave 3.40pm Greenwood Rd before Acres Rd 3.45pm Acres Rd after Diana Ave 3.47pm Windsor Rd before Samantha Riley Dr 3.49pm Samantha Riley Dr after Gainsford Dr 3.51pm Balmoral T-Way southbound 3.57pm Bella Vista Metro Mawson Ave before Florey St 3.59pm Seven Hills Rd after Bingara Cres 4.07pm Seven Hills Rd after Hilda Rd 4.09pm



Northholm Transport Guide
Northholm Transport Guide

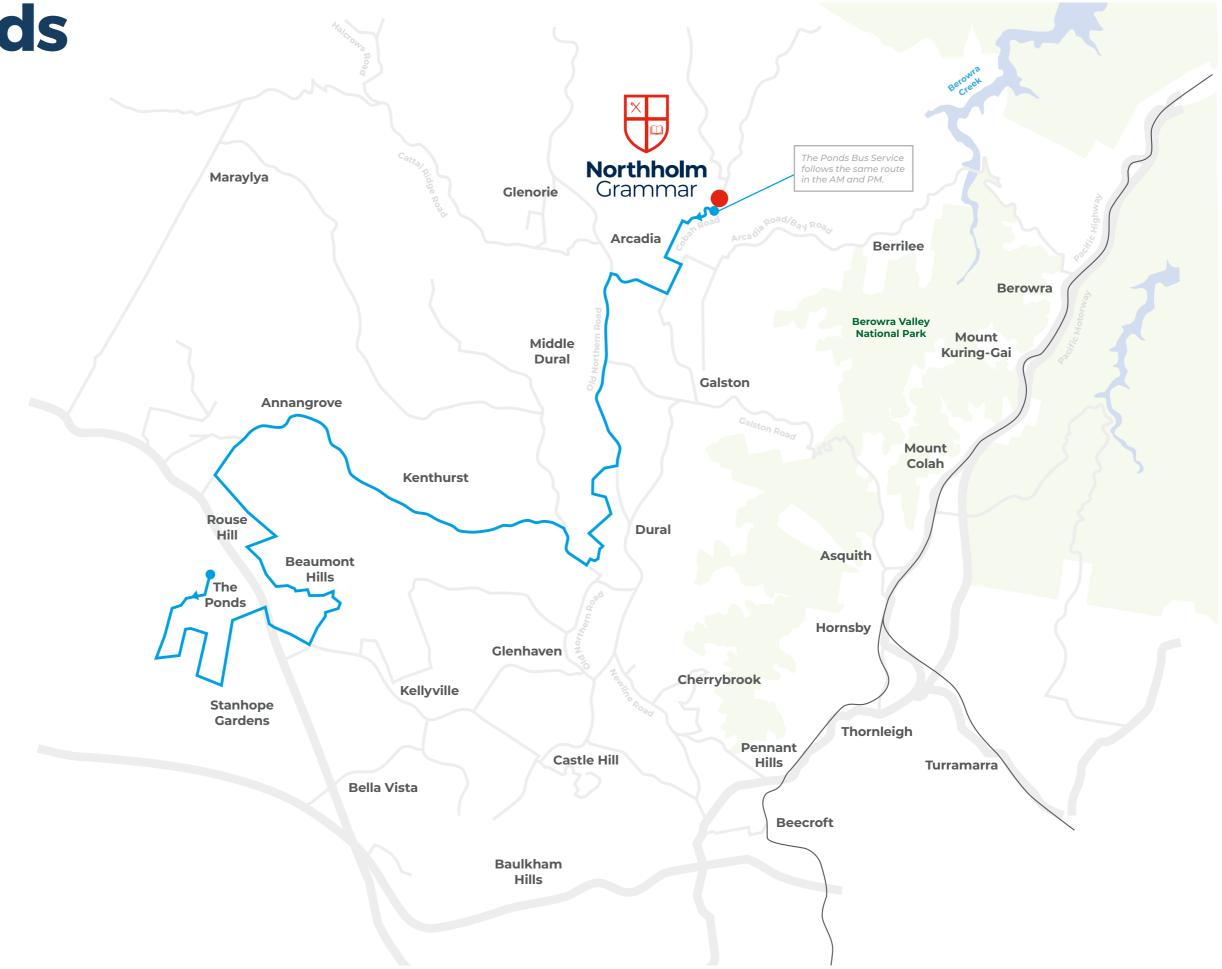
The Ponds

Morning Inbound

Schofields Rd before The Ponds Byld 6 48am The Ponds Blvd after Camomile St Ridgeline Dr at Eumina St 6.52am Ridgeline Dr opposite Katoomba St The Ponds Bvld before Teague St The Ponds Bvld before Stanhope Pkwy 7.02am Conrad Rd opposite Oakvale Ave 703am Conrad Rd after Keirle Rd Merriville Rd after Vinegar Hill Rd Samantha Riley Dr after Sanctuary Dr 7.13am The Parkway before Hotham Ave 7.17am Caddies Blvd after Grazier Rd Caddies Blvd after Main St 7.21am Kenthurst Rd before Sagars Rd 7.44am Arrive Northholm Grammar School 8.10am

Afternoon bound

Departs Northholm Grammar School 3.00pm Kenthurst Rd opposite Pellitt Ln Kenthurst Rd before Sagars Rd 3.25pm Caddies Blvd after Main St Caddies Blvd after Grazier Rd 3.49pm 3.51pm Sanctuary Dr after Bridgewood Dr The Parkway after Brampton Dr (Roy Dudley Park) The Parkway before Beaumont Dr 3.54pm Samantha Riley Dr before River Oak Ct 3.59pm Merriville Rd before Perfection Ave Conrad Rd before Palace St Conrad Rd at Oakvale Ave 4.09pm The Ponds Byld after Stanhope Pkwy 4.12pm The Ponds Byld before Teague St 4.14pm Ridgeline Dr at Katoomba St 4.17pm Ridgeline Dr opposite Eumina St The Ponds Blvd opposite Camomile St 4.24pm Schofields Rd after The Ponds Blvd



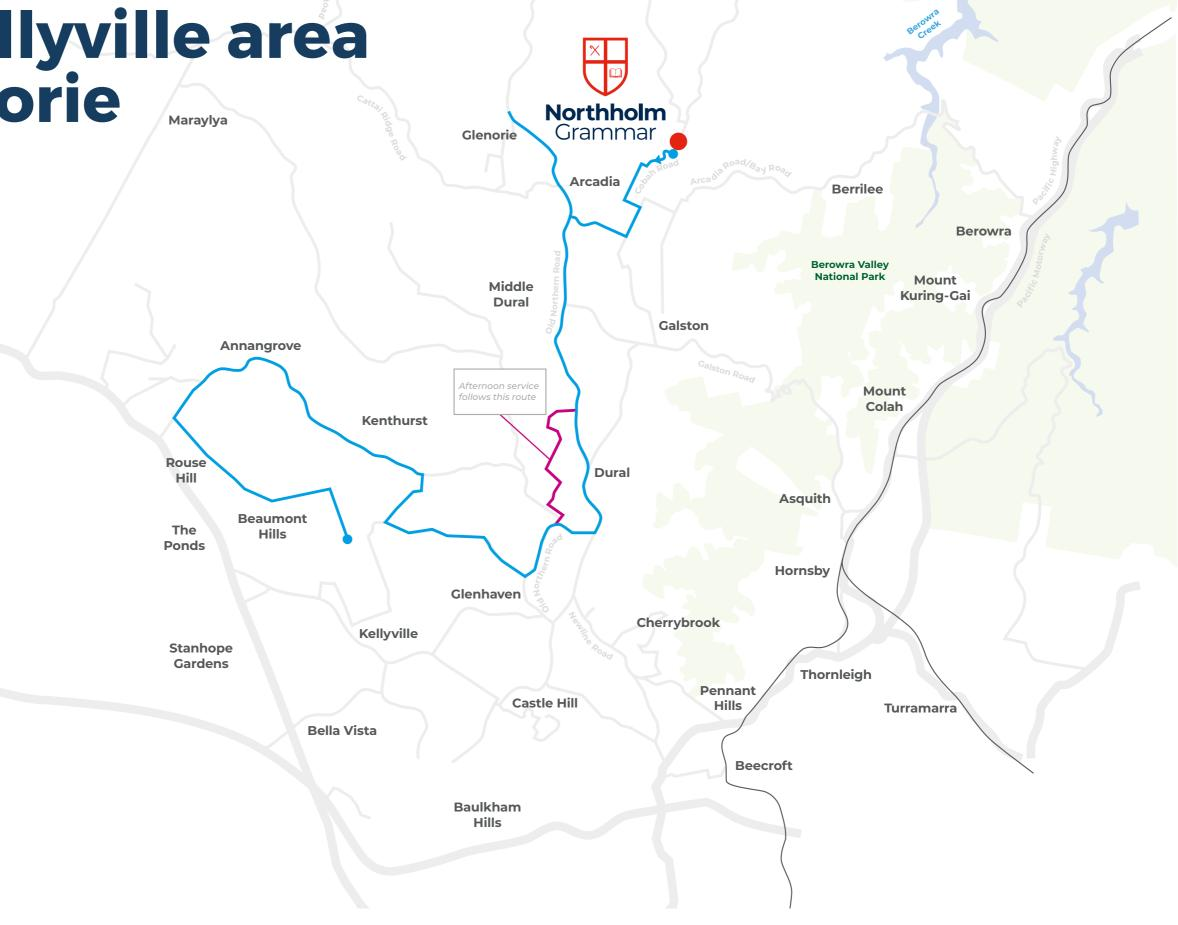
Hybrid Route – North Kellyville area and Glenorie

Morning inbound

Australian International Academy Foxall Rd 7.10am Foxall Rd after Aztec St North Kellyville Square 714am Withers Rd after Commercial Rd 718am Withers Rd after Mile End Rd Annangrove Rd after Withers Rd 7.22am Annangrove Rd after Edwards Rd 724am Annangrove Rd at Amaroo Park 7.26am Annangrove Rd after Langlands Rd 7.32am Annangrove Rd after Aston Rd Glenhaven Rd Aged Care 737am Glenhaven Rd Fire Station 7.40am Old Northern Rd after Malabar Rd Old Northern Rd after Kenthurst Rd 745am Glenorie Bakery 8.00am Northholm Grammar School

Afternoon bound

Northholm Grammar School 3.00pm 3.12pm Glenorie Bakery Old Northern Rd opposite Stonlea Cct 3.27pm Old Northern Rd after Franlee Rd 3.28pm Glenhaven Rd Fire Station 3 31pm Glenhaven Rd at shops 3.33pm Glenhaven Rd Aged Care 3.35pm Annangrove Rd opposite Aston Rd 3.40pm Annangrove Rd after Langlands Rd 3.45pm 254 Annangrove Rd 3.45pm Annangrove Rd opposite Amaroo Park 3.46pm Annangrove Rd after Edwards Rd 3.48pm Withers Rd after Mile End Rd 3.51pm Withers Rd before Commercial Rd Withers Rd after Applegum Cres 3.55pm Withers Rd opposite North Kellyville Square 3.57pm Foxall Rd after Withers Rd Australian International Academy, Foxall Rd 4.00pm



The Gables, Pitt Town and Cattai

Morning inbound

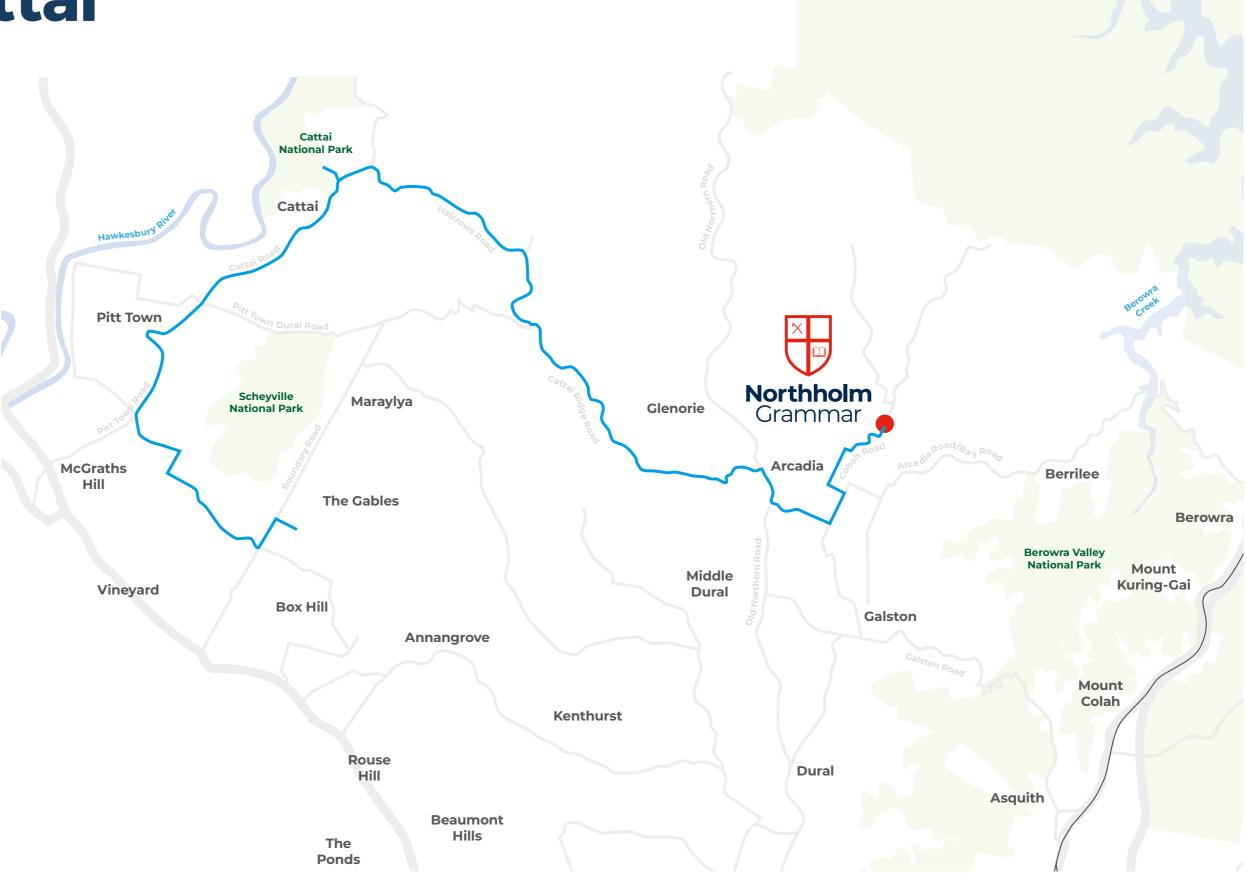
Cataract Rd after Fontana Dr 7.00am
Ogden Rd at Oakville Public School 7.09am
Eldon Street opposite IGA Pitt Town 7.15am
Vermont Sand and Soil (65 Cattai Rd) 7.24am
307 Cattai Ridge Rd (Riverside Ski Park) 7.27am
Cattai Public School, Cattai Rd 7.30am
Themeda Pl and Caddie Rd 7.40am
Halcrows Rd at Broadview Cct 7.43am
Halcrows Rd at Smallwood Rd 7.50am
Arrive Northholm Grammar School 8.05am

Afternoon bound

Leave Northholm Grammar School 3.00 pm
Halcrows Rd at Cattai Ridge Rd 3.24 pm
Halcrows Rd opposite Smallwood Rd 3.26 pm
Halcrows Rd opposite Broadview Cct 3.30 pm
Themeda Pl and Caddie Rd 3.34 pm
Cattai Public School, Cattai Rd 3.44 pm
307 Cattai Ridge Rd (Riverside Ski Park) 3.51 pm
Milestone Early Learning Centre Pitt Town,
(62 Cattai Rd) 3.54 pm

(62 Cattai Rd) 3.54pm
Eldon Street at Bird in the Hand Inn 3.59pm
Ogden Rd opposite

Oakville Public School 4.05pm
Cataract Rd before Fontana Dr 4.14pm



Pennant Hills

AM Routes

3188

Departs from Pennant Hills

7.07am: Exit Pennant Hills Station via Railway, R>Pennant Hills, R>Boundary, L>Victoria, R>New Line, R>Boundary, L>Francis Greenway, L>Macquarie (2nd), R>Kenburn, R>Shepherds, L>Purchase, R>New Line, R>James Henty, U-turn at Thomas Wilkinson and return via James Henty, R>New Line to Old Northern Rd opp Quarry Rd. Transfer to Route 638 (see pages 10-11).

3126

Departs from Pennant Hills

7.30am: Exit Pennant Hills Station via Railway, R>Pennant Hills, R>Boundary, R>New Line, R>Old Northern, Dural PO (7.48am), Old Northern, R>Wylds, L>Arcadia, L>Cobah to Northholm Grammar School.

PM Routes

3544 (follows same route as 3126 AM)

To Pennant Hills

3.00pm: *To Pennant Hills Express* via Cobah,

3.00pm: *To Pennant Hills Express* via Cobah R>Arcadia, R>Wylds, L>Old Northern, L>New Line, L>Boundary, L>Pennant Hills, L>Railway to Pennant Hills Station.

3512

To West Pennant Hills
3.05pm: Via Cobah, R>Arcadia, R>Galston,
Galston HS (3.20pm), L>Old Northern, L>New
Line, L>Boundary, L>Pennant Hills, L>Railway
to Pennant Hills Station.

3577

To Pennant Hills
4.29pm: Via Cobah, R>Arcadia, R>Galston,
L>Old Northern, L>New Line, L>Boundary,
L>Pennant Hills, L>Railway, Pennant
Hills Station.



West Pennant Hills and Beecroft

AM Routes

3102

Departs from West Pennant Hills
7.19am: Exit Aiken and Pennant Hills Rds via
Aiken, R>Taylor, L>Highs, Blacks, Blacks Rd
Terminus (7.29am), then return via Blacks,
Highs, L>Highs, L>Castle Hill, R>Old Northern,
R>Old Northern, R>Galston to Northholm
Grammar School.

3164Departs from Beecroft

7.27am: Exit Beecroft Station via Wongala, Copeland, R>York, L>Hannah, R>Cardinal, L>Pennant Hills, R>Castle Hill, R>Old Northern, opposite Oakhill College (7.44am), Old Northern, Round Corner (7.53am), Old Northern, R>Galston, to Galston HS (8.04am), then R>Galston, L>Arcadia, L>Cobah to Northholm Grammar School.

PM Routes

3625

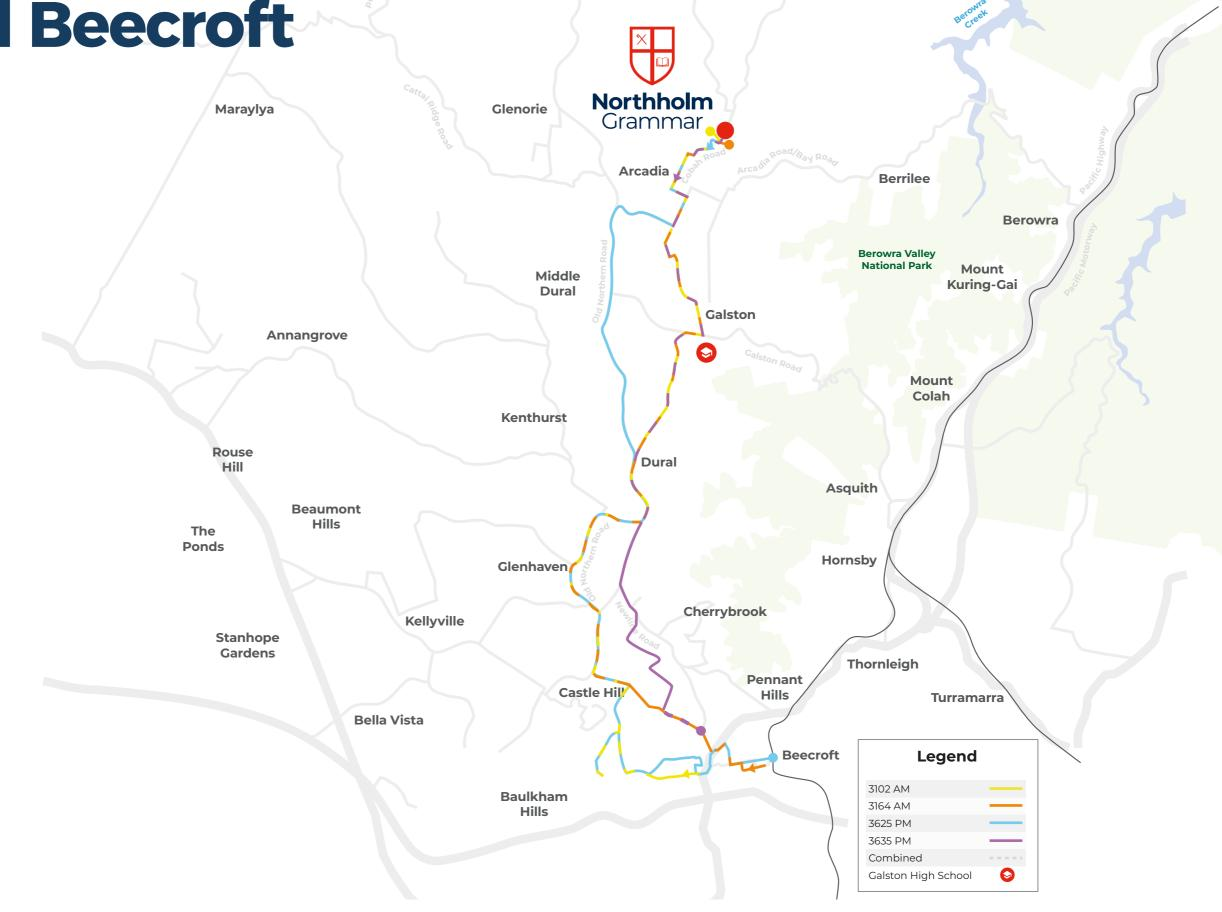
To Beecroft

3.07pm: Via Cobah, R>Arcadia, R>Wylds, L>Old Northern, Dural PS (3.26pm) Old Northern, Round Corner (3.34pm), Old Northern, Oakhill College (3.43pm), Old Northern, L>Castle Hill, R>Highs, R>Highs, to Blacks Rd turnaround, returns via Blacks, Highs, then R>Taylor, L>Aiken, L>Oratava, R>Dehlsen, L>Salina, L>Aiken, L>Pennant Hills, R>Cardinal, L>Hannah, R>Wongala to Beecroft Station.

3635

To West Pennant Hills

3.02pm: Via Cobah, R>Arcadia, R>Galston, Galston HS (3.18pm), Galston, L>Old Northern, Dural PS (3.27pm), Old Northern, Redfield College Bus Bay (3.29pm), Old Northern, L>New Line, R>David, Oakhill Shops (3.39pm), David, L>Woodgrove, R>County, L>John, R>Franklin, L>Castle Hill to Church.



Castle Hill

AM Routes

3154

Departs from Castle Hill
7.35am: Exit Castle Hill Interchange Stand A
via L>Old Northern, Round Corner (7.47am),
Old Northern, Dural PO (7.50am), Old
Northern, R>Wylds, L>Arcadia, L>Cobah to
Northholm Grammar School.

660

Departs from Castle Hill
7.19am: Exit Castlewood Dr before Jasmine
Way via Castlewood, R>Darcey, L>Crane,
L>Cecil, R>Terminus, L>Crane, R>Castle Hill
Interchange (7.29am). Transfer to Route 3154
(due at 7.35am).

638

Departs from Castle Hill
7.37am: Exit Castle Hill Interchange Stand A
via L>Old Northern, Oakhill College (7.41am),
Old Northern, Round Corner (7.50am), Old
Northern, R> Galston, L>Arcadia, L>Cobah to
Northholm Grammar School.

PM Routes

3551 To Castle Hill

3.02pm: To Castlewood Via Castle Hill via Cobah, R>Arcadia, R>Wylds, L>Old Northern, Oakhill College (3.40pm), L>Old Northern, R>Castle Hill Interchange Stand C (3.50pm),

L>Crane, R>Orange, L>Cecil, R>Crane, L>Castlewood, R>Darcey to Jarrah Pl.

3563

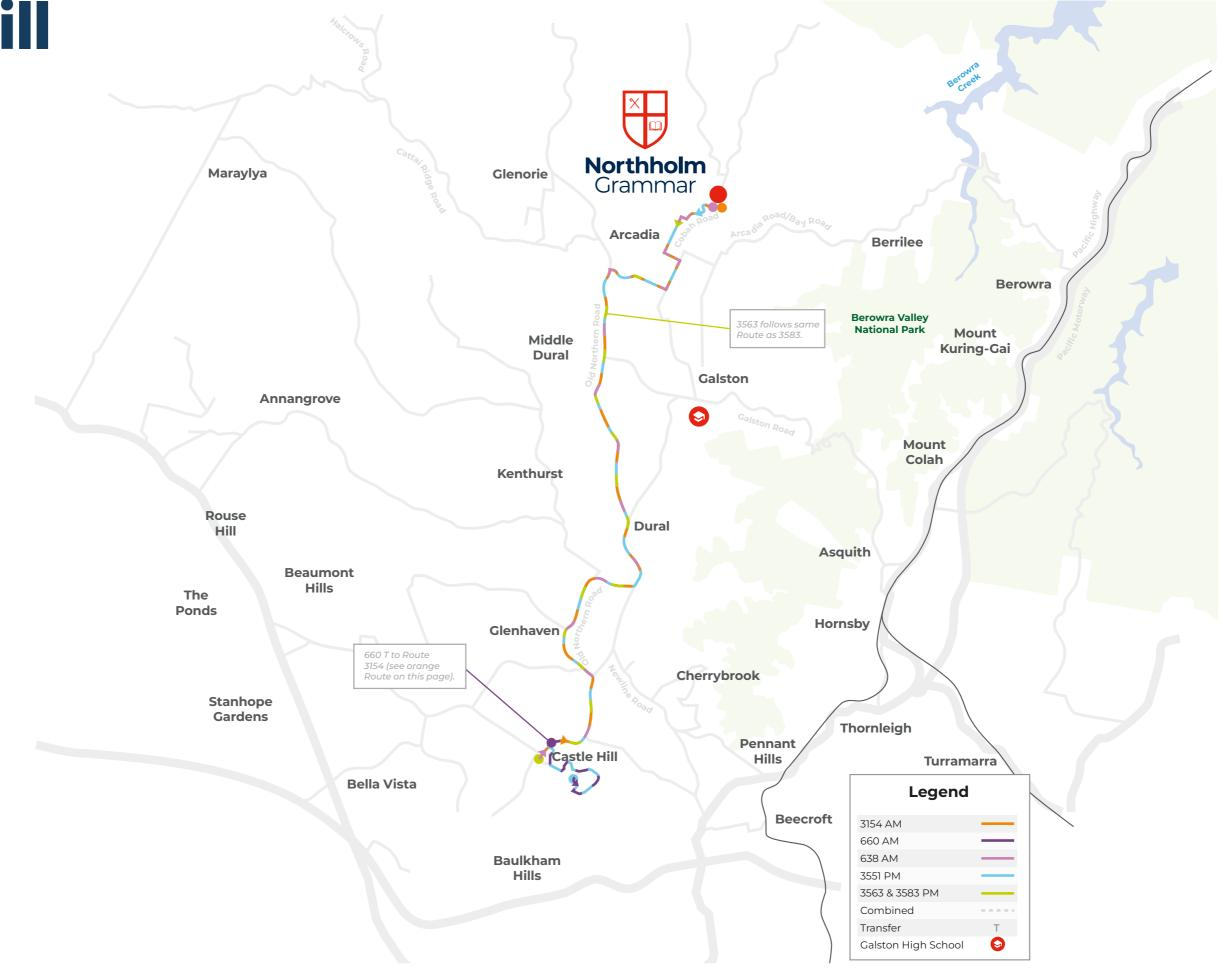
To Castle Hill

4.00pm: *To Castle Hill Via Round Corner* via Cobah, R>Arcadia, R>Wylds, L>Old Northern to Round Corner (4.20pm), continues via Old Northern, Terminus, R>Crane, R>Castle Hill Interchange.

3583

To Castle Hill

3.00pm: *Via Cobah*, R>Arcadia, R>Wylds, L>Old Northern, Round Corner (3.24pm), Old Northern, Terminus, R>Crane, R>Castle Hill Interchange.



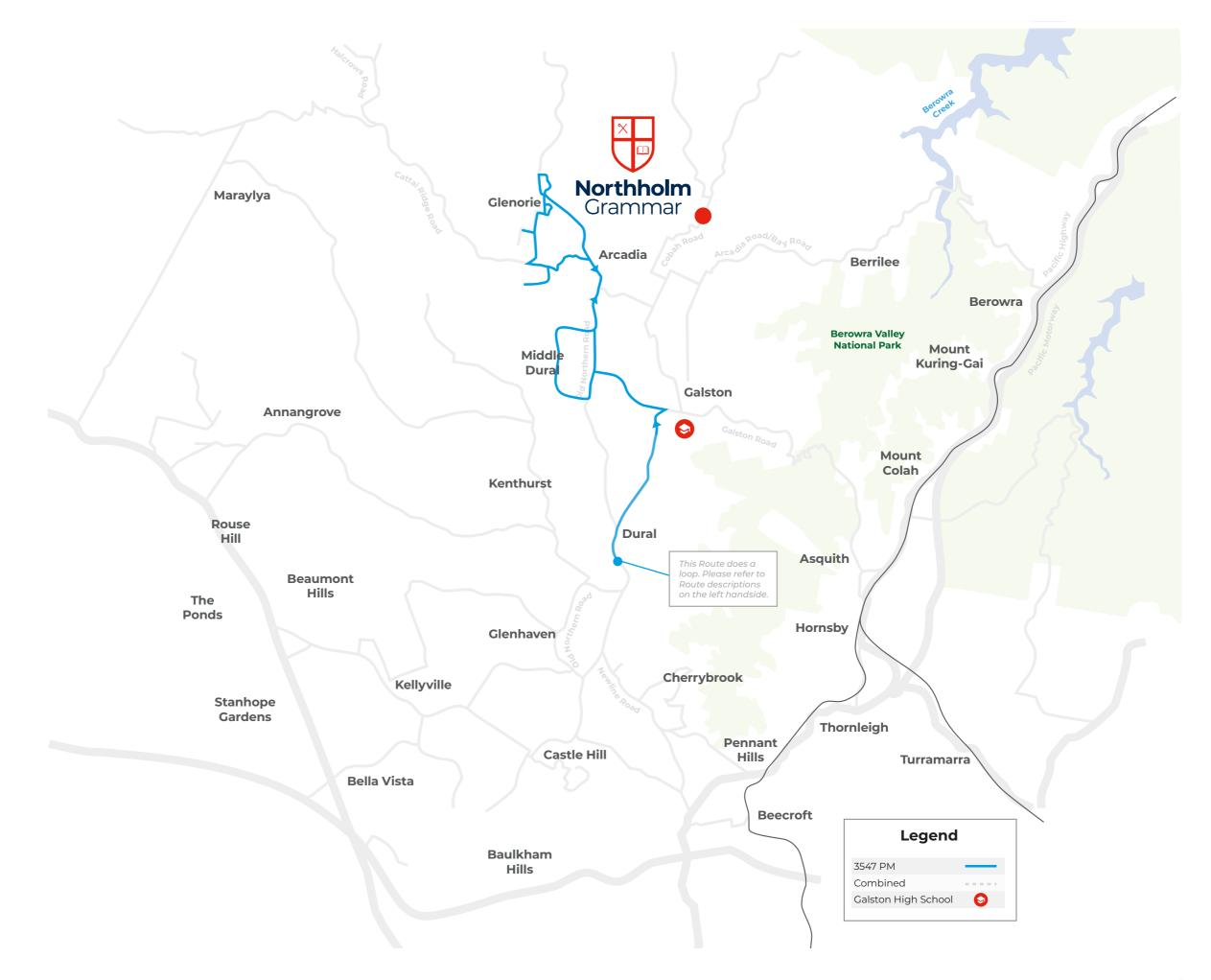
Galston

PM Route

3547

To Galston

3.26pm: Exit Calston HS via >Galston, L>Mid Dural, R>Old Northern R>Cairnes, L>Tecoma, Glenorie PS (3.39pm), Tecoma L>Timaru, L> Old Northern R>Cattai Ridge, L>Venetta to Beard, return Venetta, L>Cattai Ridge, R>Post Office, L>Boronia to Currawong, return Boronia, L>Post Office, R>Casuarina, R>Parkview, R>Post Office, R>Old Northern, Glenorie, Glenorie Shops (4.02pm), Old Northern, R>Garemym, L>Cranstons, L>Old Northern, R>Mid Dural, L>Galston.



Kenthurst, Glenhaven and Dural

AM Routes

3103

Departs from Kenthurst 7.00am: Exit Cadwells & Porters via Porters to Kenthurst Rd opp Pitt town Rd (7.06am). Transfer to Route 639 (see pages 16-17).

3195

Departs from Glenhaven
7.30am: Exit Glenhaven Rd After Benerman
via Glenhaven, L>Old Northern Rd to
Round Corner then express to Northholm
Grammar School.

PM Routes

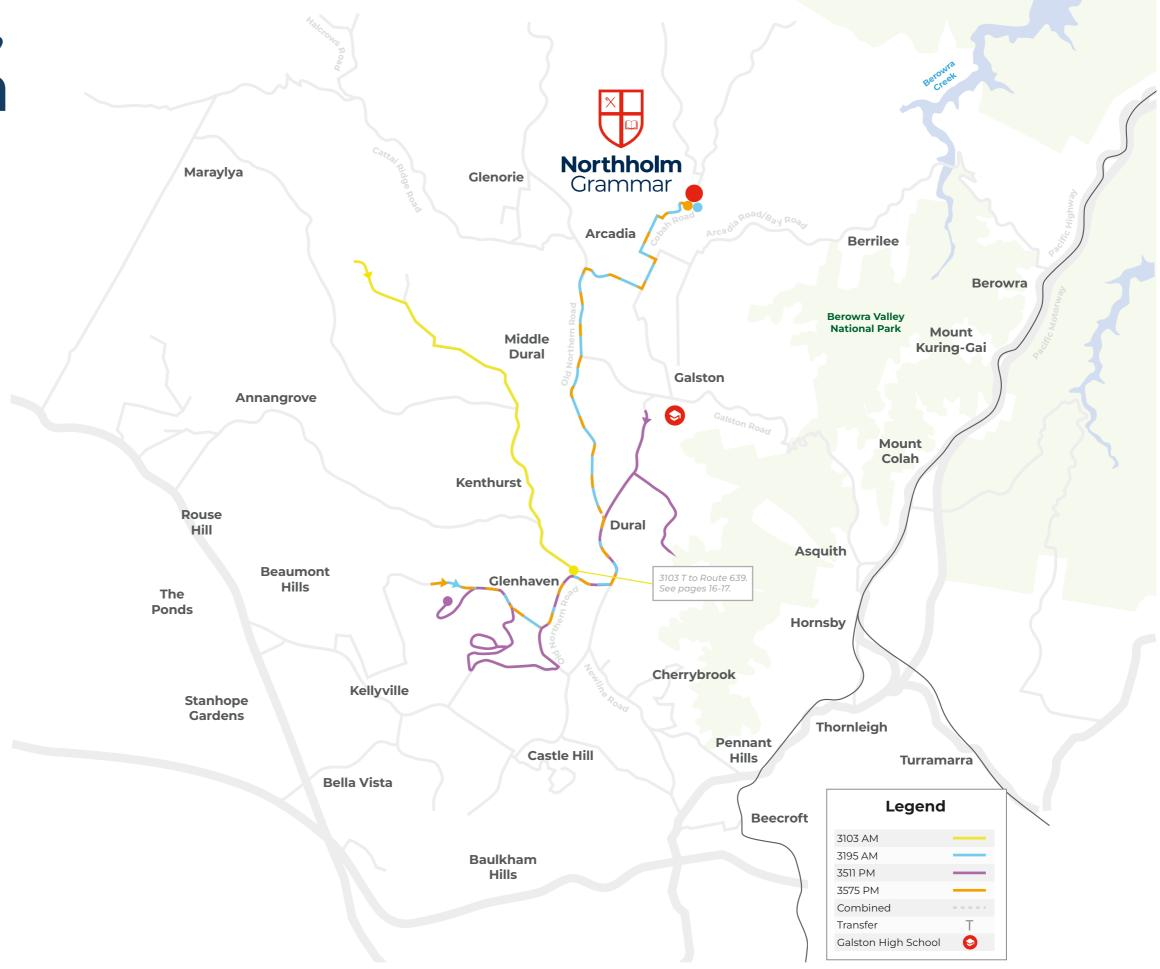
3511

To Glenhaven
3.30pm: Exit Galston HS via L> Galston,
L>Carters > Laurie to Mitchell, return Laurie,
R>Carters, L>Galston, L>Old Northern, Round
Corner (3.49pm), Old Northern, R>Gilbert, R>
Ridgecrop1st, R>Linksey, L>Greenbank Loop,
L>Grange, R> Evans, L>Glenhaven, L>Carinda,
R>Mills to Glenhaven Rd.

3575

To Glenhaven

3.15pm: *Express to Round Corner then* via Old Northern Rd, R>Glenhaven to Bannerman Rd.



Maralyla, Maroota, Canoelands and Glenorie

AM Routes

639

Departs from Maralyla

7.08am: Exit Neich Rd Before Boundary Rd via Pitt Town, Pitt Town & Kenthurst (7.23am), R>Kenthurst, R>Old Northern, Round Corner (7.34am). Transfer to Route 638 (see pages 10-11).

3172Departs from Glenorie

7.00am: Exit Old Northern & Cattai L>Cattai Ridge, R>Halcrows (7.13am) Halcrows to Smallwood, turnaround & return Halcrows, L>Cattai Ridge, L>Post Office, L>Boronia, turns at Currawong, return Boronia, L>Post Office, R>Old Northern, Glenorie Shops (7.31am), Old Northern, L>Wylds, L>Arcadia, R>Blacks, L>Arcadia, R>Galston, Galston HS (7.58am). Transfer to Route 638 or 3164. 3164 (see pages 8-9 and 10-11).

3110

Departs from Canoelands

7.24am: Exit Canoelands Rd Interchange via Old Northern, Glenorie Shops (7.37am), L>Mid Dural, R>Galston, Galston HS (7.53am). Transfer to Route 638 or 3164 (see pages 8-9 and 10-11).

PM Routes

3585

To Maralyla

3.05pm: To Maraylya Via Calston High and Pitt Town Rd via Cobah, R>Arcadia, R>Galston, Galston HS (3.21pm). Transfer to Routes 3524, 3547, 3554, 3570 (see this page and pages 12-13 and 18-19). Continues via L>Old Northern, R>Derriwong, L>Jaffa, L>Maple, R>Kenthurst, L>Annangrove to Marian College (3.48pm), return R>Annangrove, L>Kenthurst, R>Dural to Kenthurst PS (3.55pm), R>Kenthurst, L>Pitt Town, L>Lang to Alicia, return Lang, L>Pitt Town to Boundary.

3554

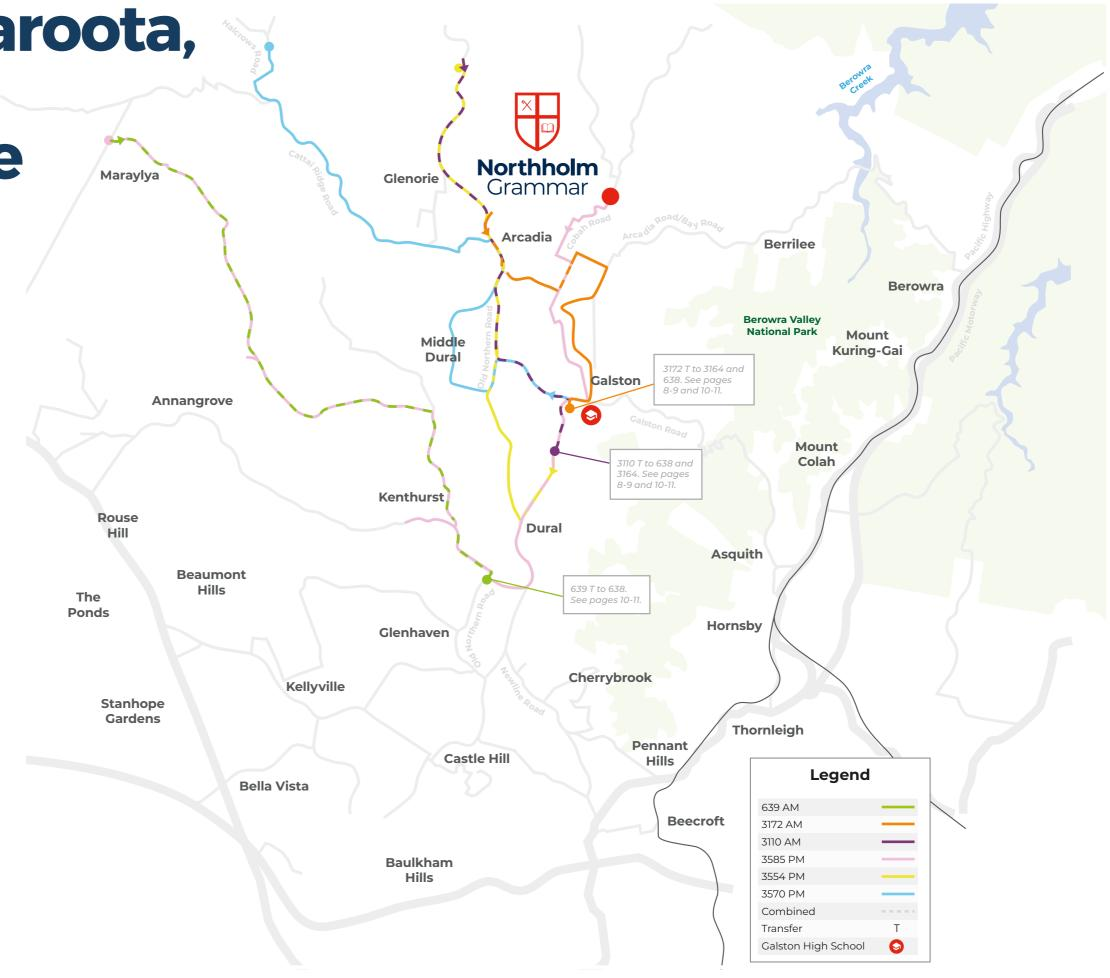
To Maroota

3.30pm: Exit Galston HS via L>Galston, R>Old Northern, R>Cairnes, L>Tecoma, Glenorie PS (3.50pm), Tecoma, L>Timaru, R>Old Northern, R>Canoelands, to Canoelands Terminus (4.05pm), turnaround & return via Canoelands, R>Old Northern to Laughtondale Gulley Rd.

3570

To Maralyla

3.30pm: Exit Galston HS via R>Galston, L>Mid Dural, L>Old Northern, R>Cranstons, (3.40pm), R>Garemyn, L>Old Northern, L>Cattai Ridge, R>Halcrows to Smallwood.



Berowra and Hornsby

AM Routes

638

Departs from Berowra Waters
7.27am: Exit Berowra Waters via Bay,
R>Arcadia, Arcadia & Cobah (7.45am). Transfer
to Route 3154, 3164, 638 or 3126 (see pages
6-7, 8-9 and 10-11).

3190

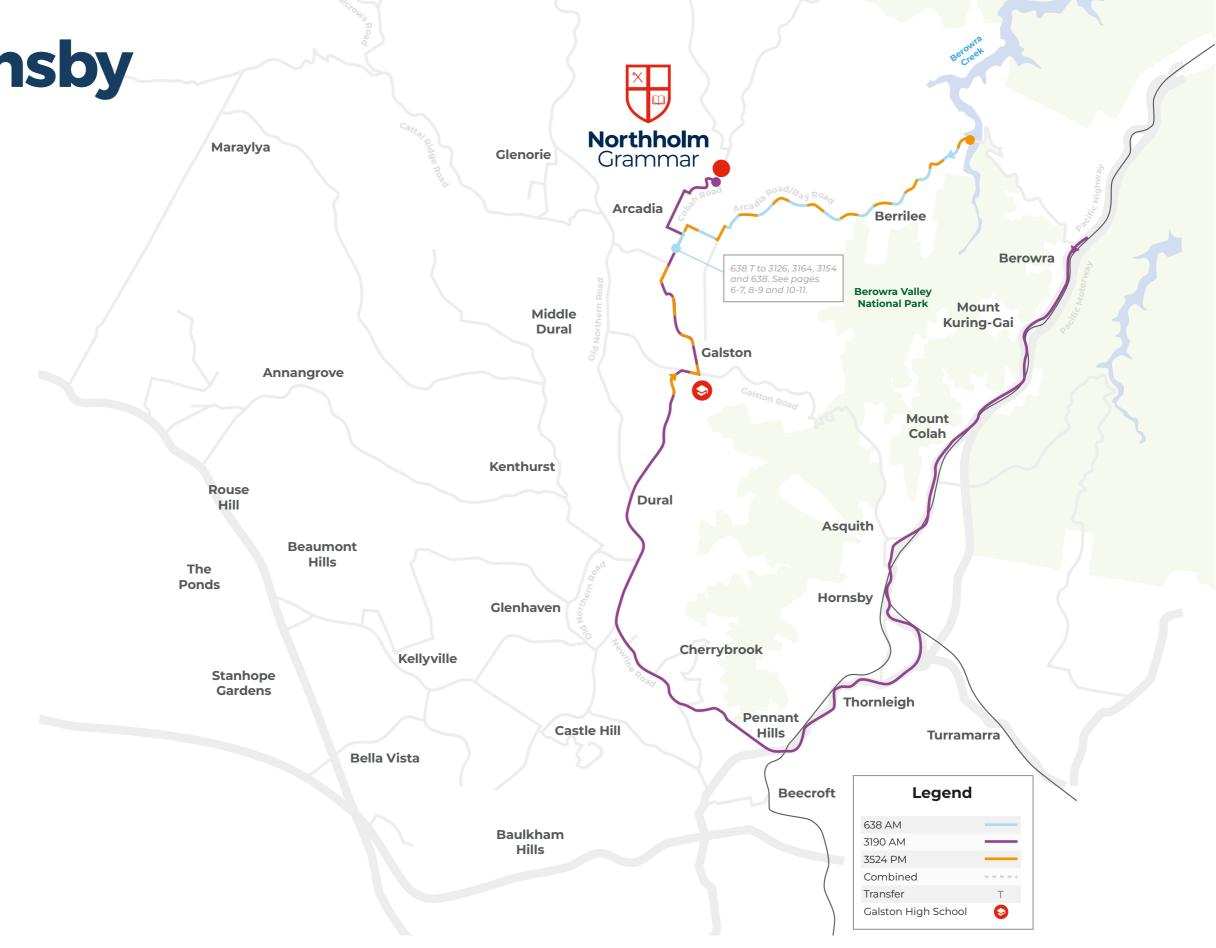
Departs from Berowra
7.00am: Exit Berowra Station via Pacific
Hwy, Mt Kuring-gai Station (7.04am), Mt
Colah Station (7.08am), Asquith Station
(7.11am), Hornsby Station (7.18am), Pacific
Hwy & Pennant Hills Rd, R>Boundary, R>New
Line, R>Old Northern, R>Calston, L>Arcadia,
L>Cobah to Northholm Grammar School.

PM Route

3524

To Berowra

3.30pm: Exit Galston HS via Galston, L>Arcadia, Arcadia PS (3.43pm), Arcadia, Bay, Chilcott Rd (3.53pm), Bay to Berowra.



Northholm Transport Guide
Northholm Transport Guide

Box Hill

AM Route

3160

Departs from Box Hill
7.10am: Exit Old Pitt Town & Terry Rd via Old
Pitt Town, L>Nelson, U-turn at Blind, return
via Nelson, Mason, L>Terry, L>Alan, L>Windsor,
L>Nelson, L>Hynds, Nelson & Edwards Bus
Bay, (7.23am), L>Nelson, R>Edwards, L>
Annangrove, R>Kenthurst, R>Old Northern,
Round Corner (7.45am). Transfer to Route 638
(see pages 10-11).

PM Route

3552 To Box Hill

Letoken Way.

3.20pm: Exit Galston HS via L>Galston, L>Old Northern, R>Kenthurst, L>Kenthurst, R>Hills Grammar (3.43pm), R>Kenthurst, L>Annangrove, R>Edwards, L>Nelson, R>Hynds, Edwards & Nelson Bus Bay (4.02pm), L>Nelson, L>Mason, R>Terry, R>George, L>Old Pitt Town, L>Terry, R>Windsor, R>Mount Carmel, L>Brahman to

