

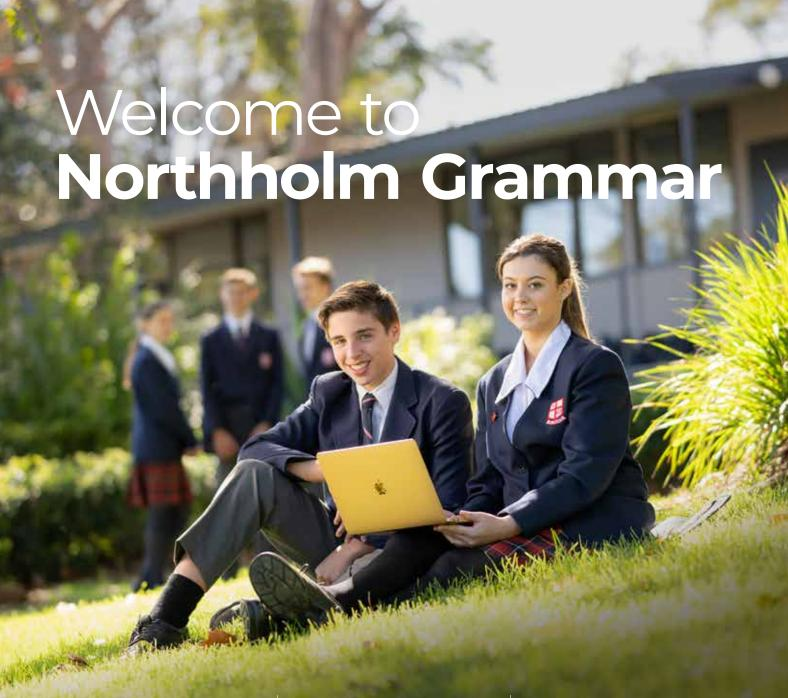
Northholm Transport Guide

Challenging minds. Creating futures.

Contents

Welcome to Northholm Grammar	1
Kellyville	2
The Ponds	4
Pennant Hills	6
West Pennant Hills and Beecroft	8
Castle Hill	10
Galston	12
Kenthurst, Glenhaven and Dural	14
Maralyla, Maroota, Canoelands and Glenorie	16
Berowra and Hornsby	18
Box Hill	20





Northholm Grammar has been welcoming families of Sydney's Hills and Hornsby Shires since 1983.

Northholm Grammar School's commitment began with a vision of a dynamic, caring school that would foster the worth of the individual, encourage academic and sporting excellence and promote Christian values. It is a family-centred school which looks upon its students, parents and staff as part of a community striving for a common goal.

Northholm Grammar delivers a distinctive education that offers a level of care, beyond that available at larger independent schools, where each child is known, respected, cared for and cared about.

Northholm Grammar's educational philosophy is firmly based on the principle of academic intentionality with pastoral attentiveness.

We seek to challenge every student by raising academic expectations and celebrating their 'growth' because we value the importance of achieving one's potential. At the same time, we value the maintenance of a pastoral character to an education, where children are engaged in the learning process and our delivery attends to the experience in a personalised way which achieves a holistic approach to their development.

The idyllic campus, nestled in natural bushland, is a hidden gem in Arcadia. Closely connected to the Hills and Hornsby Districts of northern Sydney, Northholm is situated on a picturesque 10 hectares which provides students with the space and opportunity to flourish. Northholm connects to Castle Hill, Hornsby, Galston, Berowra, Rouse Hill and more within an easy drive of 25 minutes or less. Bus services through Transport NSW link the School with surrounding suburbs, the Hills and Hornsby Shires and the Pennant Hills and Beecroft stations. In addition, Northholm operates a private bus service in the Kellyville/Rouse Hill and The Ponds area every morning and afternoon.

The following pages contain the bus services available to students commuting to and from Northholm.

Christopher BradburyPrincipal

Kellyville

BUS₁

Morning Inbound

Seven Hills Rd opposite Hilda Rd 700am Bella Vista Metro Mawson Ave after Florey St 7.10am Balmoral T-Way northbound 712am Sam Riley Dr after Macquarie Ave 7.16am Windsor Rd after Sam Riley Dr 7.18am Greenwood Rd after Womboyne Ave 7.24am 7.29am Wrights Rd before Jonquil Pde Green Rd after Wrights Rd 7.32am Then express to Northholm Grammar School Arrive Northholm Grammar School

Afternoon bound

Departs Northholm Grammar School 3.00pm Wrights Rd after Green Rd 3.38pm Wrights Rd after St Pauls Ave 3.40pm Greenwood Rd before Acres Rd 3.45pm Windsor Rd before Sam Riley Dr 3.49pm Sam Riley Dr after Gainsford Dr 3.51pm Balmoral T-Way southbound 3.57pm Bella Vista Metro Mawson Ave before Florey St 3.59pm Seven Hills Rd after Hilda Rd 4.09pm

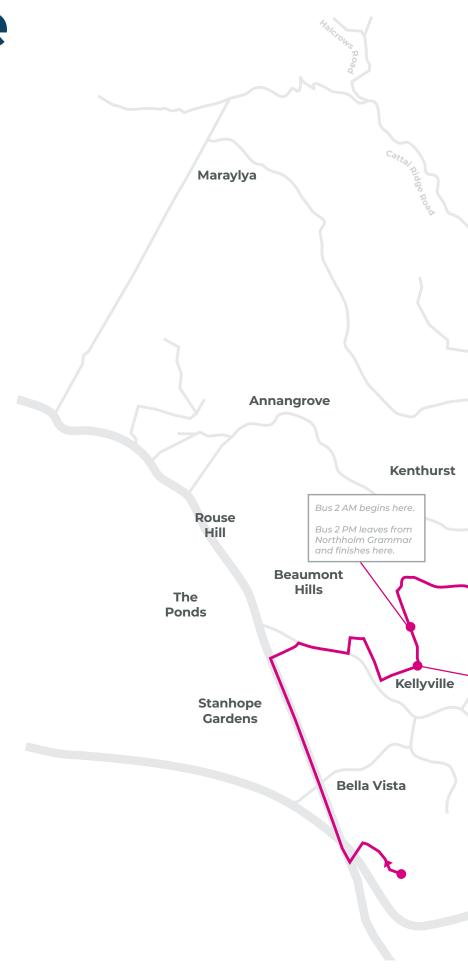
BUS 2

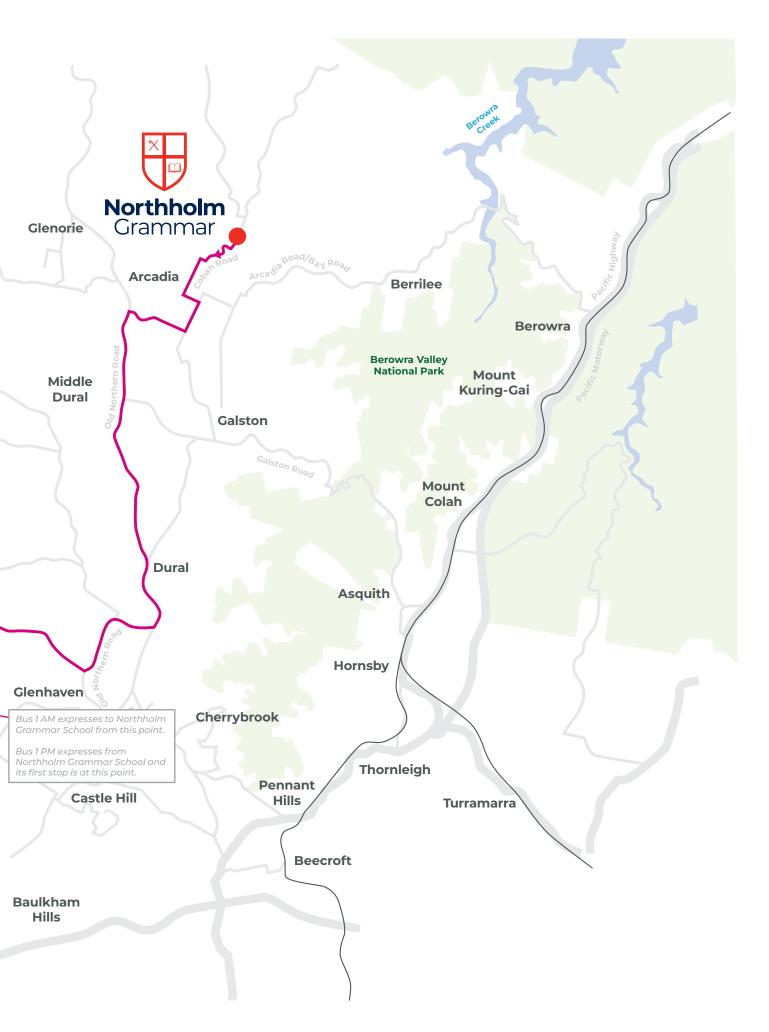
Morning inbound

Green Rd opposite Ted Pike Reserve 7.25am Glenhaven Rd before Holland Rd 7.33am Glenhaven Rd at Glenhaven Rural Fire Brigade 7.38am 482 Old Northern Rd Dural (between Malabar & Franlee Rds) 7.42am Arrive Northholm Grammar School 8.07am

Afternoon bound

Departs Northholm Grammar School 3.00pm 663 Old Northern Rd Dural (between Franlee & Malabar Rds) 3.24pm Glenhaven Rd opp Glenhaven Rural Fire Brigade 3.28pm Glenhaven Rd at Shops before Hyde Ave 3.30pm Glenhaven Rd opp Holland Rd 3.32pm Green Rd at Ted Pike Reserve 3.39pm





The Ponds

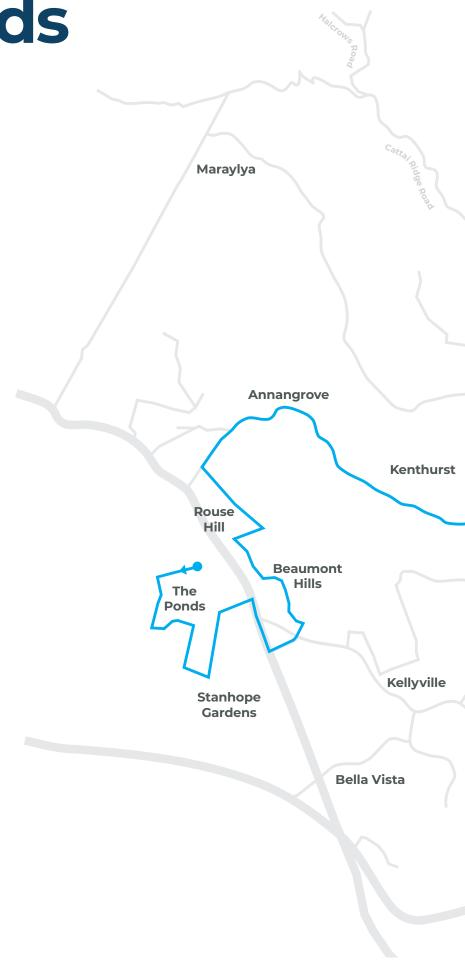
Morning Inbound

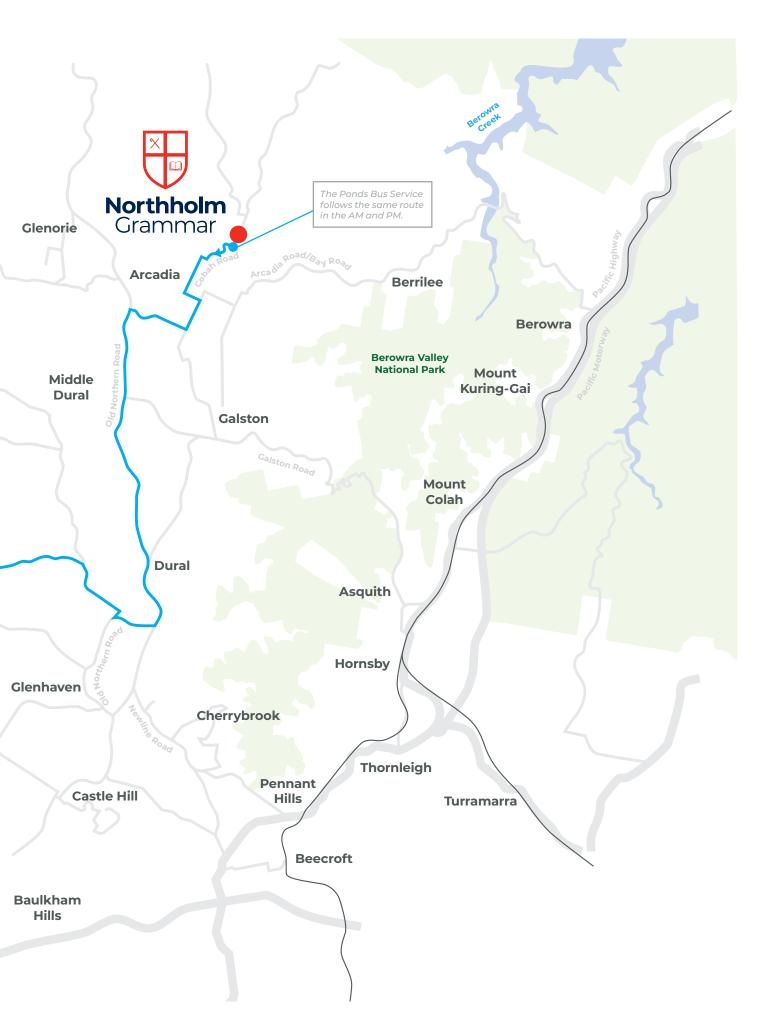
Schofields Rd before	
The Ponds Bvld	6.50am
Ridgeline Dr after Katoomba St	6.58am
The Ponds Bvld before Teague St	7.00am
The Ponds Bvld before	
Stanhope Pkwy	7.02am
Conrad Rd after Belbourne St	7.03am
Conrad Rd after Keirle Rd	7.05am
Merriville Rd after Vinegar Hill Rd	7.07am
Sam Riley Dr after Sanctuary Dr	7.13am
The Parkway before Hotham Ave	7.17am
Caddies Blvd after Grazier Rd	7.20am
Caddies Blvd after Main St	7.21am
Withers Rd before Brushwood Dr	7.24am
Withers Rd after Mile End Rd	7.26am
Annangrove Rd after Withers Rd	7.28am
Annangrove Rd after Edwards Rd	7.30am
Annangrove Rd at Amaroo Park	7.32am
Annangrove Rd after Langlands Rd	7.34am
Annangrove Rd after Aston Rd	7.38am
Kenthurst Rd before Sagars Rd	7.44am

Afternoon bound

Arrive Northholm Grammar School

Departs Northholm Grammar School	3.00pm
Kenthurst Rd before Sagars Rd	3.25pm
Annangrove Rd opposite Aston Rd	3.31pm
Annangrove Rd by Langlands Rd	3.35pm
Annangrove Rd opposite	
Amaroo Park	3.38pm
Annangrove Rd before Edwards Rd	3.40pm
Annangrove Rd before Withers Rd	3.42pm
Withers Rd at Mile End Rd	3.44pm
Withers Rd before Wellgate Ave	3.46pm
Caddies Blvd after Main St	3.48pm
Caddies Blvd after Grazier Rd	3.49pm
The Parkway after Brampton Dr	
(Roy Dudley Park)	3.53pm
The Parkway before Beaumont Dr	3.54pm
Sam Riley Dr before River Oak Ct	3.59pm
Merriville Rd before Perfection Ave	4.06pm
Conrad Rd before Palace St	4.08pm
Conrad Rd before Yarrandale St	4.09pm
The Ponds Bvld after	
Stanhope Pkwy	4.12pm
The Ponds Bvld before Teague St	4.14pm
Ridgeline Dr before Stanhope Pkwy	4.17pm
Schofields Rd after The Ponds Blvd	4 25nm





Pennant Hills

AM Routes

3188

Departs from Pennant Hills

7.07am: Exit Pennant Hills Station via Railway, R>Pennant Hills, R>Boundary, L>Victoria, R>New Line, R>Boundary, L>Francis Greenway, L>Macquarie (2nd), R>Kenburn, R>Shepherds, L>Purchase, R>New Line, R>James Henty, U-turn at Thomas Wilkinson and return via James Henty, R>New Line to Old Northern Rd opp Quarry Rd. Transfer to Route 638 (see pages 10-11).

3126

Departs from Pennant Hills

7.30am: Exit Pennant Hills Station via Railway, R>Pennant Hills, R>Boundary, R>New Line, R>Old Northern, Dural PO (7.48am), Old Northern, R>Wylds, L>Arcadia, L>Cobah to Northholm Grammar School.

PM Routes

3544 (follows same route as 3126 AM)
To Pennant Hills
3.00pm: *To Pennant Hills Express* via Cobah,
R>Arcadia, R>Wylds, L>Old Northern, L>New
Line, L>Boundary, L>Pennant Hills, L>Railway
to Pennant Hills Station.

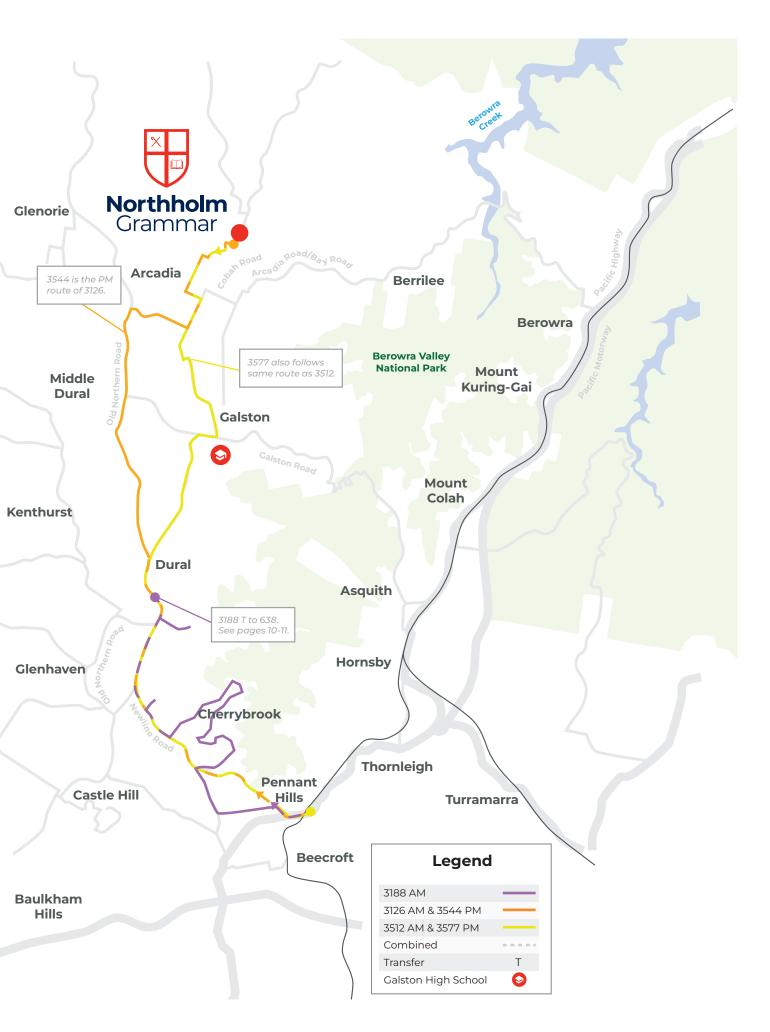
3512

To West Pennant Hills 3.05pm: *Via Cobah*, R>Arcadia, R>Galston, Galston HS (3.20pm), L>Old Northern, L>New Line, L>Boundary, L>Pennant Hills, L>Railway to Pennant Hills Station.

3577

To Pennant Hills
4.29pm: Via Cobah, R>Arcadia, R>Galston,
L>Old Northern, L>New Line, L>Boundary,
L>Pennant Hills, L>Railway, Pennant
Hills Station





West Pennant Hills and Beecroft

AM Routes

3102

Departs from West Pennant Hills
7.19am: Exit Aiken and Pennant Hills Rds via
Aiken, R>Taylor, L>Highs, Blacks, Blacks Rd
Terminus (7.29am), then return via Blacks,
Highs, L>Highs, L>Castle Hill, R>Old Northern,
R>Old Northern, R>Galston to Northholm
Grammar School.

3164

Departs from Beecroft
7.27am: Exit Beecroft Station via Wongala,
Copeland, R>York, L>Hannah, R>Cardinal,
L>Pennant Hills, R>Castle Hill, R>Old
Northern, opposite Oakhill College (7.44am),
Old Northern, Round Corner (7.53am), Old
Northern, R>Galston, to Galston HS (8.04am),
then R>Galston, L>Arcadia, L>Cobah to
Northholm Grammar School.

PM Routes

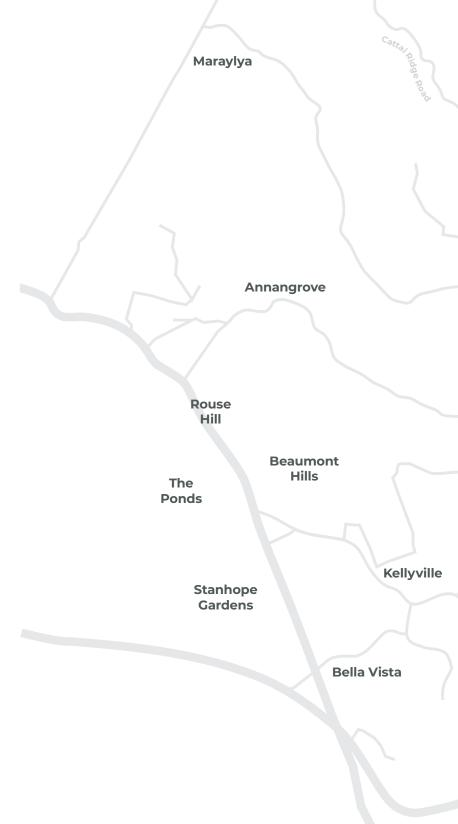
3625

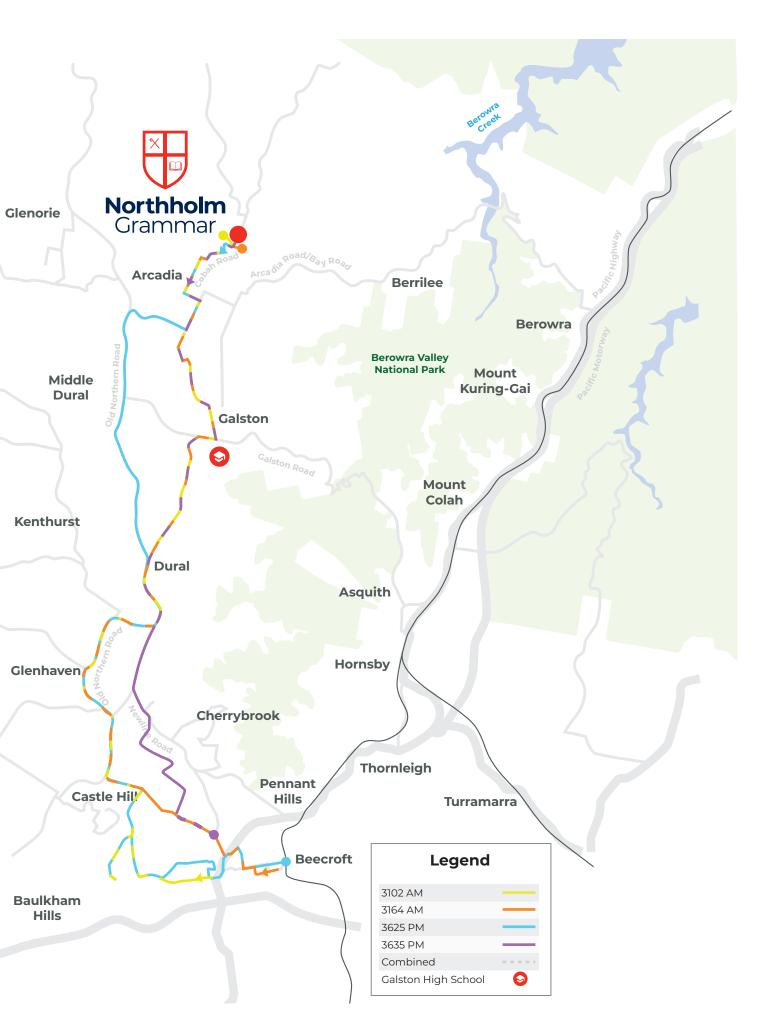
To Beecroft

3.07pm: Via Cobah, R>Arcadia, R>Wylds, L>Old Northern, Dural PS (3.26pm) Old Northern, Round Corner (3.34pm), Old Northern, Oakhill College (3.43pm), Old Northern, L>Castle Hill, R>Highs, R>Highs, to Blacks Rd turnaround, returns via Blacks, Highs, then R>Taylor, L>Aiken, L>Oratava, R>Dehlsen, L>Salina, L>Aiken, L>Pennant Hills, R>Cardinal, L>Hannah, R>Wongala to Beecroft Station.

3635

To West Pennant Hills 3.02pm: *Via Cobah*, R>Arcadia, R>Galston, Galston HS (3.18pm), Galston, L>Old Northern, Dural PS (3.27pm), Old Northern, Redfield College Bus Bay (3.29pm), Old Northern, L>New Line, R>David, Oakhill Shops (3.39pm), David, L>Woodgrove, R>County, L>John, R>Franklin, L>Castle Hill to Church.





Castle Hill

AM Routes

3154

Departs from Castle Hill
7.35am: Exit Castle Hill Interchange Stand A
via L>Old Northern, Round Corner (7.47am),
Old Northern, Dural PO (7.50am), Old
Northern, R>Wylds, L>Arcadia, L>Cobah to
Northholm Grammar School.

660

Departs from Castle Hill
7.19am: Exit Castlewood Dr before Jasmine
Way via Castlewood, R>Darcey, L>Crane,
L>Cecil, R>Terminus, L>Crane, R>Castle Hill
Interchange (7.29am). Transfer to Route 3154
(due at 7.35am).

638

Departs from Castle Hill
7.37am: Exit Castle Hill Interchange Stand A
via L>Old Northern, Oakhill College (7.41am),
Old Northern, Round Corner (7.50am), Old
Northern, R> Galston, L>Arcadia, L>Cobah to
Northholm Grammar School.

PM Routes

3551

To Castle Hill
3.02pm: *To Castlewood Via Castle Hill* via
Cobah, R>Arcadia, R>Wylds, L>Old Northern,
Oakhill College (3.40pm), L>Old Northern,
R>Castle Hill Interchange Stand C (3.50pm),
L>Crane, R>Orange, L>Cecil, R>Crane,
L>Castlewood, R>Darcey to Jarrah Pl.

3563

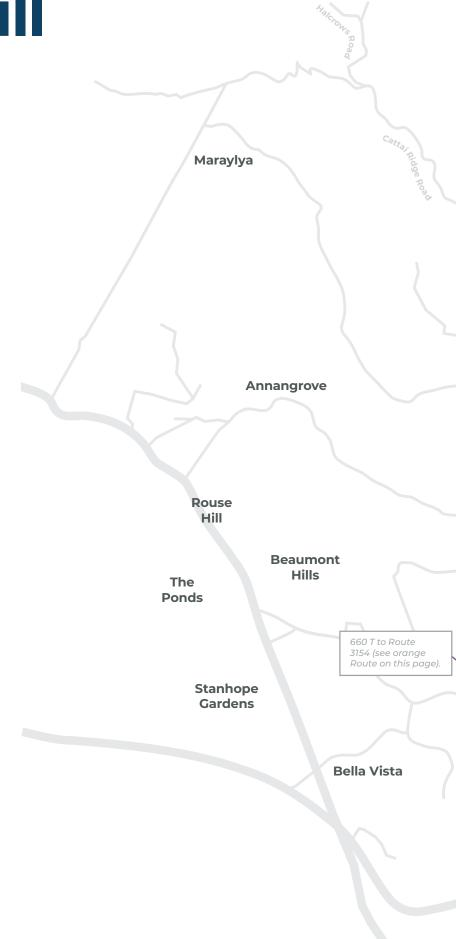
To Castle Hill

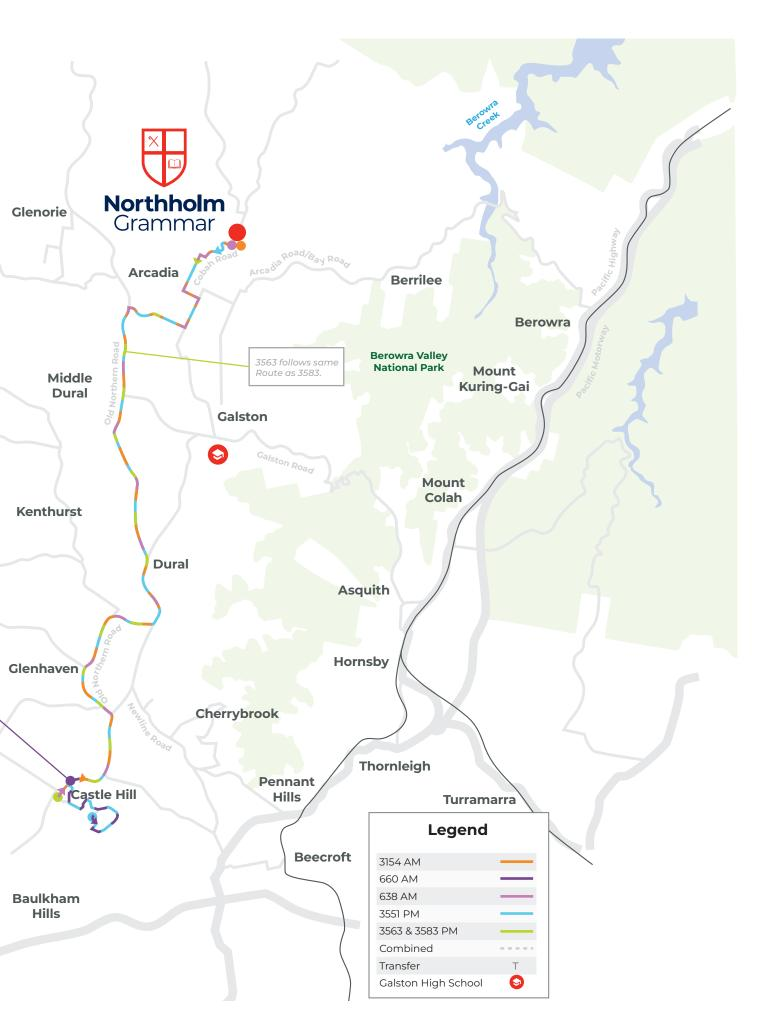
4.00pm: *To Castle Hill Via Round Corner* via Cobah, R>Arcadia, R>Wylds, L>Old Northern to Round Corner (4.20pm), continues via Old Northern, Terminus, R>Crane, R>Castle Hill Interchange.

3583

To Castle Hill

3.00pm: *Via Cobah*, R>Arcadia, R>Wylds, L>Old Northern, Round Corner (3.24pm), Old Northern, Terminus, R>Crane, R>Castle Hill Interchange.





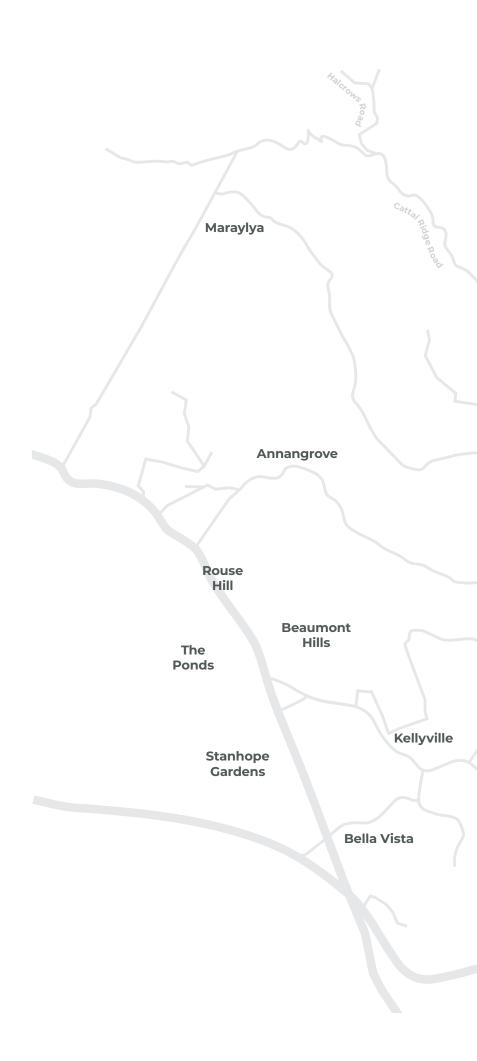
Galston

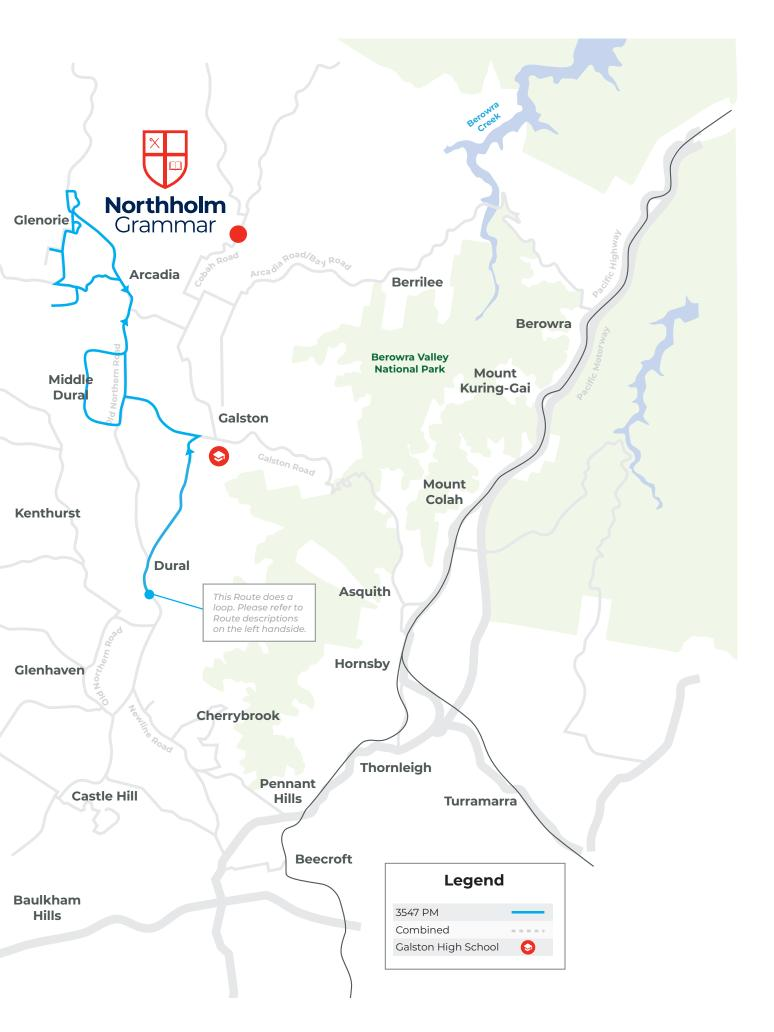
PM Route

3547

To Galston

3.26pm: Exit Galston HS via >Galston, L>Mid Dural, R>Old Northern R>Cairnes, L>Tecoma, Glenorie PS (3.39pm), Tecoma L>Timaru, L> Old Northern R>Cattai Ridge, L>Venetta to Beard, return Venetta, L>Cattai Ridge, R>Post Office, L>Boronia to Currawong, return Boronia, L>Post Office, R>Casuarina, R>Parkview, R>Post Office, R>Old Northern, Glenorie, Glenorie Shops (4.02pm), Old Northern, R>Garemym, L>Cranstons, L>Old Northern, R>Mid Dural, L>Galston.





Kenthurst, Glenhaven and Dural

AM Routes

3103

Departs from Kenthurst 7.00am: Exit Cadwells & Porters via Porters to Kenthurst Rd opp Pitt town Rd (7.06am). Transfer to Route 639 (see pages 16-17).

3195

Departs from Glenhaven
7.30am: Exit Glenhaven Rd After Benerman
via Glenhaven, L>Old Northern Rd to
Round Corner then express to Northholm
Grammar School.

PM Routes

3511

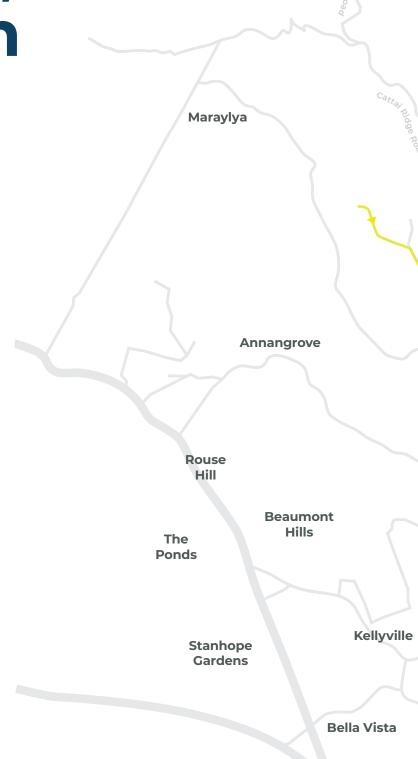
To Glenhaven

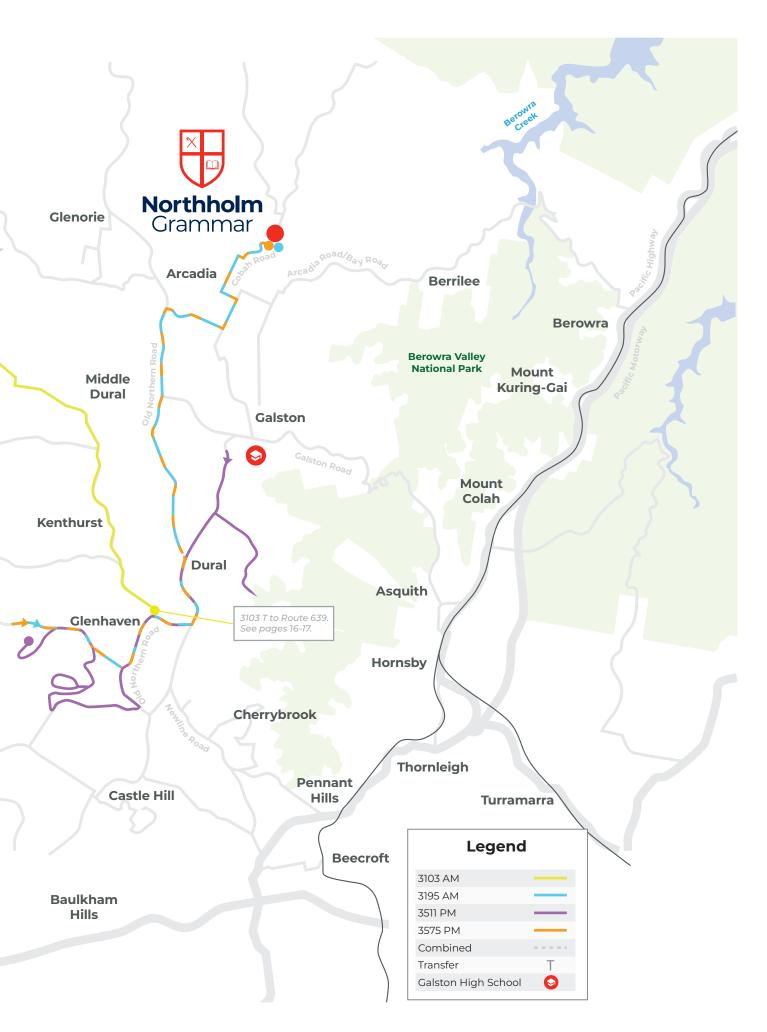
3.30pm: Exit Galston HS via L> Galston, L>Carters >Laurie to Mitchell, return Laurie, R>Carters, L>Galston, L>Old Northern, Round Corner (3.49pm), Old Northern, R>Gilbert, R> Ridgecrop1st, R>Linksey, L>Greenbank Loop, L>Grange, R> Evans, L>Glenhaven, L>Carinda, R>Mills to Glenhaven Rd.

3575

To Glenhaven

3.15pm: Express to Round Corner then via Old Northern Rd, R>Glenhaven to Bannerman Rd.





Maralyla, Maroota, Canoelands and Glenorie

AM Routes

639

Departs from Maralyla

7.08am: Exit Neich Rd Before Boundary Rd via Pitt Town, Pitt Town & Kenthurst (7.23am), R>Kenthurst, R>Old Northern, Round Corner (7.34am). Transfer to Route 638 (see pages 10-11).

3172

Departs from Glenorie

7.00am: Exit Old Northern & Cattai L>Cattai Ridge, R>Halcrows (7.13am) Halcrows to Smallwood, turnaround & return Halcrows, L>Cattai Ridge, L>Post Office, L>Boronia, turns at Currawong, return Boronia, L>Post Office, R>Old Northern, Glenorie Shops (7.31am), Old Northern, L>Wylds, L>Arcadia, R>Blacks, L>Arcadia, R>Galston, Galston HS (7.58am). Transfer to Route 638 or 3164. 3164 (see pages 8-9 and 10-11).

3110

Departs from Canoelands

7.24am: Exit Canoelands Rd Interchange via Old Northern, Glenorie Shops (7.37am), L>Mid Dural, R>Galston, Galston HS (7.53am). Transfer to Route 638 or 3164 (see pages 8-9 and 10-11).

PM Routes

3585

To Maralyla

3.05pm: To Maraylya Via Galston High and Pitt Town Rd via Cobah, R>Arcadia, R>Galston, Galston HS (3.21pm). Transfer to Routes 3524, 3547, 3554, 3570 (see this page and pages 12-13 and 18-19). Continues via L>Old Northern, R>Derriwong, L>Jaffa, L>Maple, R>Kenthurst, L>Annangrove to Marian College (3.48pm), return R>Annangrove, L>Kenthurst, R>Dural to Kenthurst PS (3.55pm), R>Kenthurst, L>Pitt Town, L>Lang to Alicia, return Lang, L>Pitt Town to Boundary.

3554

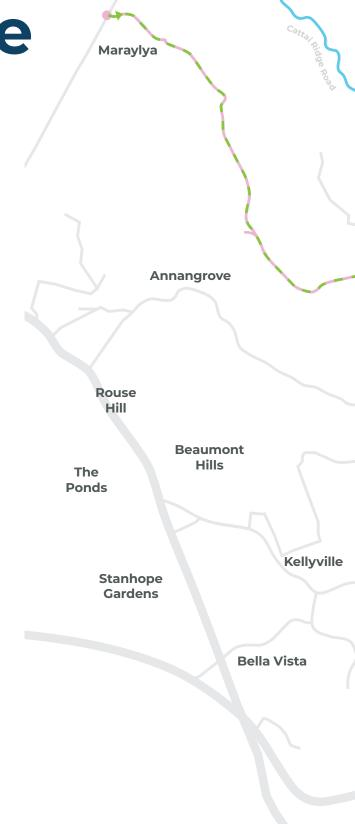
To Maroota

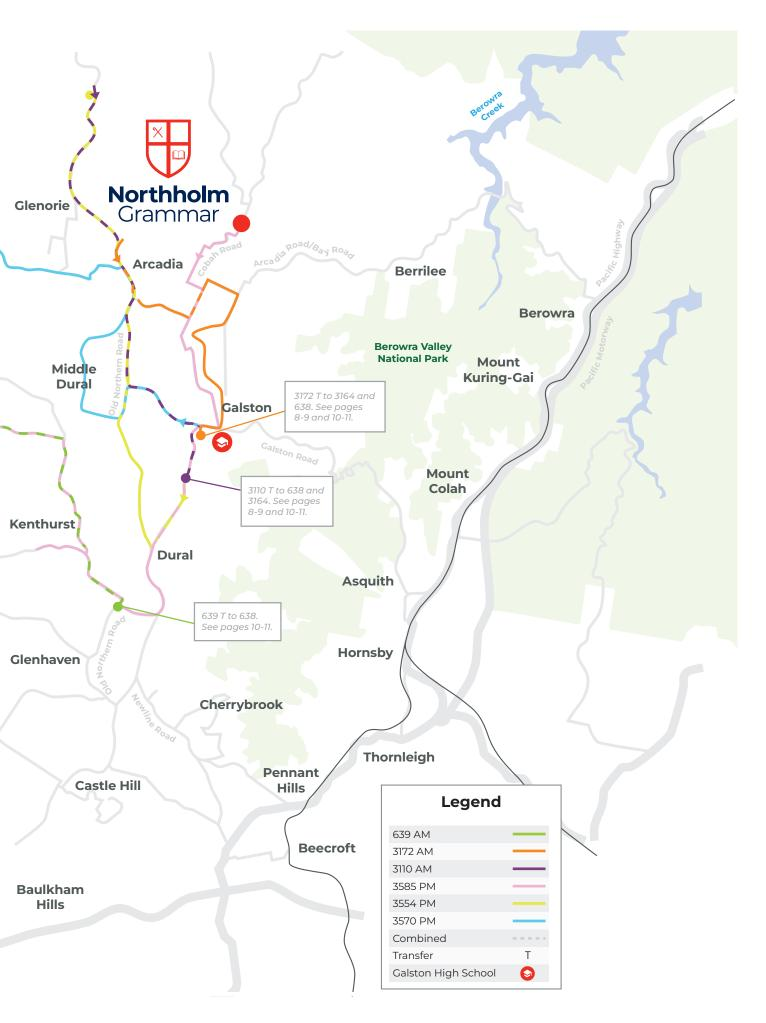
3.30pm: Exit Galston HS via L>Galston, R>Old Northern, R>Cairnes, L>Tecoma, Glenorie PS (3.50pm), Tecoma, L>Timaru, R>Old Northern, R>Canoelands, to Canoelands Terminus (4.05pm), turnaround & return via Canoelands, R>Old Northern to Laughtondale Gulley Rd.

3570

To Maralyla

3.30pm: Exit Galston HS via R>Galston, L>Mid Dural, L>Old Northern, R>Cranstons, (3.40pm), R>Garemyn, L>Old Northern, L>Cattai Ridge, R>Halcrows to Smallwood.





Berowra and Hornsby

AM Routes

638

Departs from Berowra Waters 7.27am: *Exit Berowra Waters* via Bay, R>Arcadia, Arcadia & Cobah (7.45am). Transfer to Route 3154, 3164, 638 or 3126 (see pages 6-7, 8-9 and 10-11).

3190

Departs from Berowra

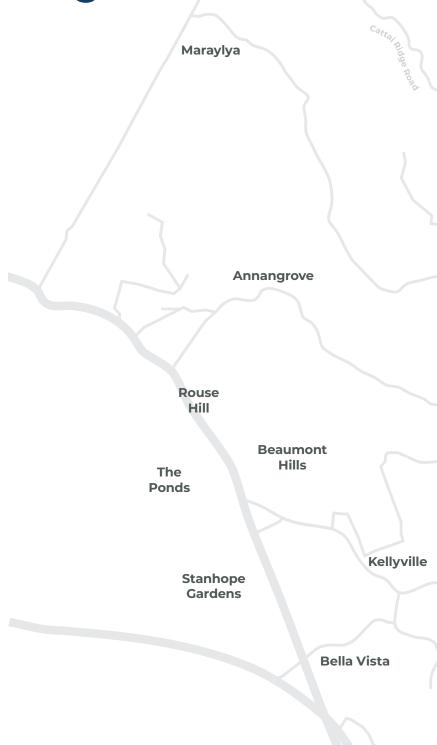
7.00am: Exit Berowra Station via Pacific Hwy, Mt Kuring-gai Station (7.04am), Mt Colah Station (7.08am), Asquith Station (7.11am), Hornsby Station (7.18am), Pacific Hwy & Pennant Hills Rd, R>Boundary, R>New Line, R>Old Northern, R>Galston, L>Arcadia, L>Cobah to Northholm Grammar School.

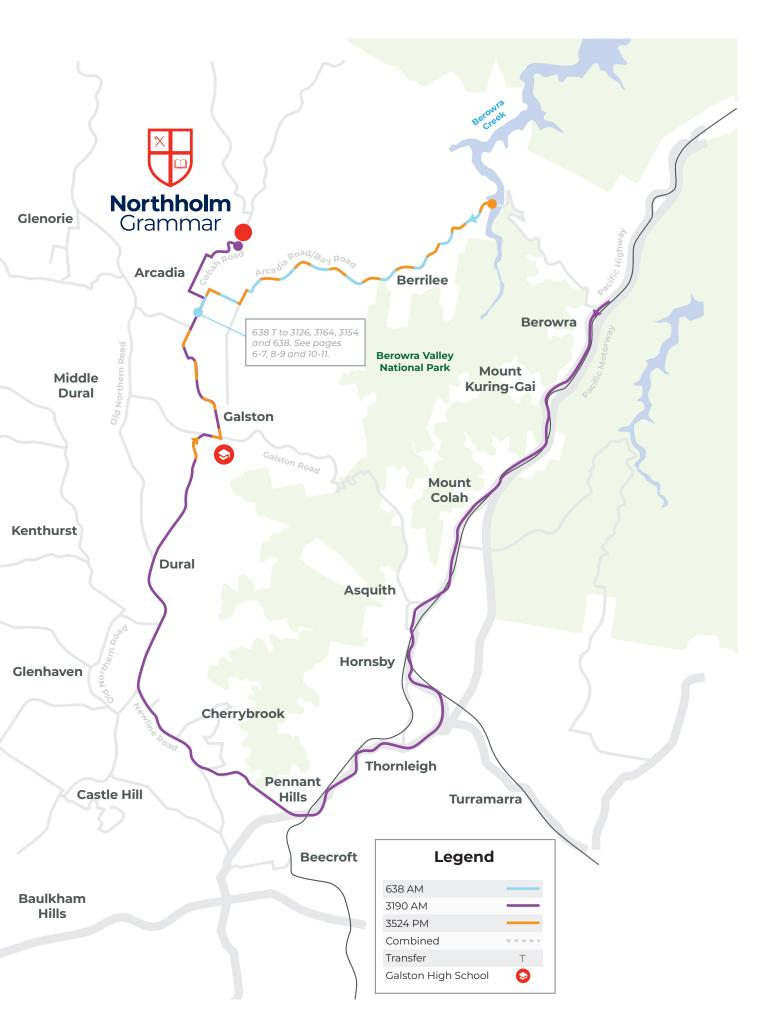
PM Route

3524

To Berowra

3.30pm: Exit Galston HS via Galston, L>Arcadia, Arcadia PS (3.43pm), Arcadia, Bay, Chilcott Rd (3.53pm), Bay to Berowra.





Box Hill

AM Route

3160

Departs from Box Hill
7.10am: Exit Old Pitt Town & Terry Rd via Old
Pitt Town, L>Nelson, U-turn at Blind, return
via Nelson, Mason, L>Terry, L>Alan, L>Windsor,
L>Nelson, L>Hynds, Nelson & Edwards Bus
Bay, (7.23am), L>Nelson, R>Edwards, L>
Annangrove, R>Kenthurst, R>Old Northern,
Round Corner (7.45am). Transfer to Route 638
(see pages 10-11).

PM Route

3552

To Box Hill
3.20pm: Exit Galston HS via L>Galston,
L>Old Northern, R>Kenthurst, L>Kenthurst,
R>Hills Grammar (3.43pm), R>Kenthurst,
L>Annangrove, R>Edwards, L>Nelson,
R>Hynds, Edwards & Nelson Bus Bay
(4.02pm), L>Nelson, L>Mason, R>Terry,
R>George, L>Old Pitt Town, L>Terry,
R>Windsor, R>Mount Carmel, L>Brahman to
Letoken Way.



